Town & Country Planning and Development Consultancy



SUPPORTING STATEMENT: 'CALL FOR SITES'

Residential and Commercial

Renewables and Sustainable

Education and Health

Leisure, Recreation and Tourism

Agriculture and Farms

July 2016

of the Street

Poringland

Norfolk

Rural and Countryside

Mixed use and diversification

A second second

Charity and Community

Land North of Heath Loke and to the West

Site Potential and Assessment

Norfolk Office 01603 516319

Parker Planning Services Ltd Ketteringham Hall Ketteringham Norfolk, NR18 9SR

Suffolk Office 01473 356297

Parker Planning Services Ltd The Suffolk Enterprise Centre, Felaw Maltings, Ipswich, Suffolk, IP2 8SJ

© Copyright Parker Planning Services Ltd

www.parkerplanningservices.co.uk



INFORMATION

Date	June 2016	
Local Planning Authority South Norfolk		
Client Steve Kittle and Jane Liddle		
Proposal Description Residential Development Site Allocations		
Site Address	Land to the North of Heath Loke and to the West of the Street, Poringland	



CONTENTS

1	INT	TRODUCTION	. 1
2	SIT	FE AND CONTEXT	. 2
3	AC	CESSIBILITY	. 5
4	NA	TIONAL PLANNING POLICY	. 6
	4.1	NATIONAL PLANNING POLICY FRAMEWORK (NPPF)	. 6
	4.2	ASSESSMENT	. 6
5	AS	SESSMENT OF SUSTAINABLE DEVELOPMENT	. 7
	5.1	DELIVERABILITY OF THE SITE	. 7
	5.2	ECONOMIC CONSIDERATIONS	. 7
	5.3	SOCIAL CONSIDERATIONS	. 8
	5.4	ACCESS TO SERVICES AND FACILITIES	. 8
6	CO	ONCLUSIONS	10



1 INTRODUCTION

The following Supporting Statement has been prepared in support of a 'Call for Sites' application by Parker Planning Services Ltd in relation to a site on land north of Heath Loke and west of the street, Poringland located in the administrative boundary of South Norfolk District Council. It is proposed the site be used to accommodate residential development. The purpose of this report is to demonstrate that the principle of development is acceptable on the proposed site.



2 SITE AND CONTEXT

The proposal site is situated on agricultural land, with no landscape features. To the east of the site is a newly built residential development and to the west is further agricultural land.

The site is located 300 metres to the west of Poringland village centre, where there are a variety of services and facilities easily accessible. Designated as a key service centre in South Norfolk, the village is identified as being situated amongst settled plateau farmland. The site is well related to the existing residential development of Heath close and is located just outside of Poringland development boundary.

The site is not identified by the Environment agency as being within a flood zone and there are no features or designations found on the MAGIC database.



Figure 1 – Aerial View of site and its relationship to Poringland. (OS Maps Online)



Land North of Heath Loke, Poringland Supporting Statement: 'Call for Sites'



Figure 2 – Aerial image of site and the surrounding area



Dealing with Planning Applications and Development Proposals in East Anglia and the whole of the UK



Land North of Heath Loke, Poringland Supporting Statement: 'Call for Sites'

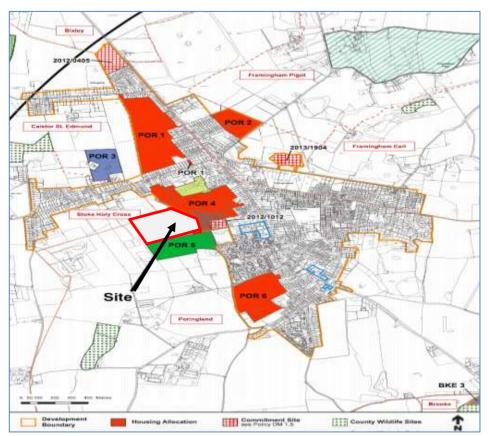


Figure 3: Map extract showing the settlement boundary of Poringland (South Norfolk District Council)

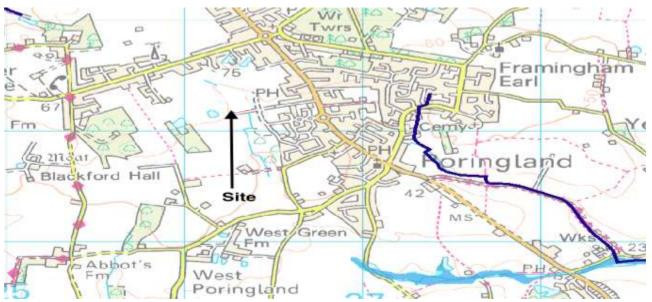


Figure 4: Map extract showing Flood zones near the site (Environment Agency)



3 ACCESSIBILITY

It is proposed that the primary access for this site be situated to the north of the site, attaching it to the road network of the new Heath Close development. Of which access points from this estate lead onto Heath Loke and Stoke road. This allows access to the main services in Poringland on The St and is 3 miles drive to the A146 and A47. Any development of the site will result in increased traffic movement on these highways.



Figure 5: Plan displaying the proposed access point into the development as well as a suggested site layout for part of the site, which will be the subject of a planning application shortly. We are proposing the whole site as a site allocations.



4 NATIONAL PLANNING POLICY

4.1 NATIONAL PLANNING POLICY FRAMEWORK (NPPF)

Paragraph 14 of the NPPF states that, 'at the heart of the National Planning Policy Framework is a presumption in favour of sustainable development, which should be seen as a golden thread running through both plan-making and decision-taking'. Paragraph 7 of the NPPF goes on to define three dimensions of sustainable development:

- Economic Contributing to building a strong, responsive and competitive economy.
- Social Supporting strong, vibrant and healthy communities.
- Environmental Contributing to protecting and enhancing our natural, built and historic environment.

It further goes onto state that sites that are to be considered acceptable for development should also be:

- Available
- Suitable
- Achievable

4.2 ASSESSMENT

The NPPF promotes in favour of sustainable development where a wide variety of services and facilities are on offer within the locality of the site. Taking into consideration the NPPF when looking at the proposed site, it is considered that there is a strong argument in support of the proposal site constituting a sustainable location. Further details of how the proposal constitutes sustainable development can be found in Section 5 'Assessment of Sustainable Development'.



5 ASSESSMENT OF SUSTAINABLE DEVELOPMENT

5.1 DELIVERABILITY OF THE SITE

Available - There are no known issues with the site; services are easily connectable and readily available.

Suitable - The site is located on the edge of a designated principal settlement with a good range of services and facilities available. It is therefore highly suitable for development. The delivery of the site would contribute towards meeting central government desires for the provision of further housing across the country.

Achievable – The site is suitable and available for development. Development of the site will commence and shall be delivered within the 5 year required period.

5.2 ECONOMIC CONSIDERATIONS

It is considered that the proposal will result in economic benefits directly within Poringland but also within the wider area of North Norfolk.

Work and employment will be created for local persons and businesses involved in the physical construction of any development. It is also considered that construction workers will make use of local services and facilities during the construction period. Furthermore, in the long-term it is likely that trades people will be required to help maintain the development.

Additionally, it is considered that any occupiers of a development would make use of local services and facilities ensuring their vitality, viability and longevity thus contributing significantly to the local economy.



5.3 SOCIAL CONSIDERATIONS

The site is located next to a principal settlement. It is considered the development of the site would help contribute to the supporting and maintaining local services and communities.

It should be further highlighted that a rising population and an increased life expectancy will require more homes, services and facilities. Household sizes are becoming smaller as more people remain single for longer or become single and thus require more homes to cater for this trend. Increased life expectancy further means that more sheltered housing and elderly care facilities are required.

Creating more supply and choice of housing will help to lower the price and affordability of housing. If the house price – income ratio continues to widen, home owners will have less disposable income as mortgages/rents increase.

5.4 ACCESS TO SERVICES AND FACILITIES

There is a pressing need to find the best location for new development to have access to services and facilities. Services must be provided for an increasingly aging population, and all services must take into account the rising levels of disability in the population. This includes building homes to lifetime homes standards as well as providing specialised accommodation.

The site has good access to local services and facilities within walking distance. The most important services and facilities to consider when assessing whether the site is a sustainable location is key community facilities such as education, religion, employment, groceries, transportation, community uses and recreation.

Services, facilities and employment opportunities within a 1-mile radius include:

- Bus stop on The St. Hourly services to Norwich, Bungay and Southwold. (Distance: 0.2 miles)
- Heathgate Doctor's Surgeries. (Distance: 0.2 miles)

Land North of Heath Loke, Poringland Supporting Statement: 'Call for Sites'



- Poringland Library (Distance: 0.2 miles)
- Recycling centre at The St. (Distance 0.2 miles)
- Poringland Primary School and Nursery. (Distance 0.4 miles)
- Framingham Earl High School. (Distance 0.7 miles)
- The Royal Oak. Public House. (Distance 0.4 miles)
- Poringland Village Hall. (Distance 0.3 miles)
- Budgens, Village Store. (Distance 0.3 miles)
- Lucca Hair, Hairdressers. (Distance 0.3 miles)
- Goodfellas Barber Shop. (Distance 0.3 miles)
- The Co-operative Pharmacy. (Distance 0.5 miles)
- Poringland Insurance and Financial Consultants. (Distance 0.5 miles)

In Poringland, there is a variety of services and facilities on offer to sustain this new development, it is therefore considered that this is a sustainable location in line with National Planning Policy Framework.

As such it is considered that the site has by far enough services and facilities on offer for new development to be provided and for the site to be considered a sustainable location in line with the National Planning Policy Framework. Policy 5 of Norfolk's 3rd Local Transport Plan states,

"New development should be well located and connected to existing facilities so as to minimise the need to travel and reduce reliance on the private car or the need for new infrastructure. Local planning authorities should implement policies as part of their Local Development Frameworks to help achieve this."

With this in mind it is considered that the level of facilities and services within walking distance is proportional to the size of this development. There will be footpaths running from this site to these services, thus allowing residents to access these safely by foot. Overall it is considered, that this development will help reduce the over reliance of cars for travel and equally that there is by far enough services located within Poringland to sustain residential development in this location.



6 CONCLUSIONS

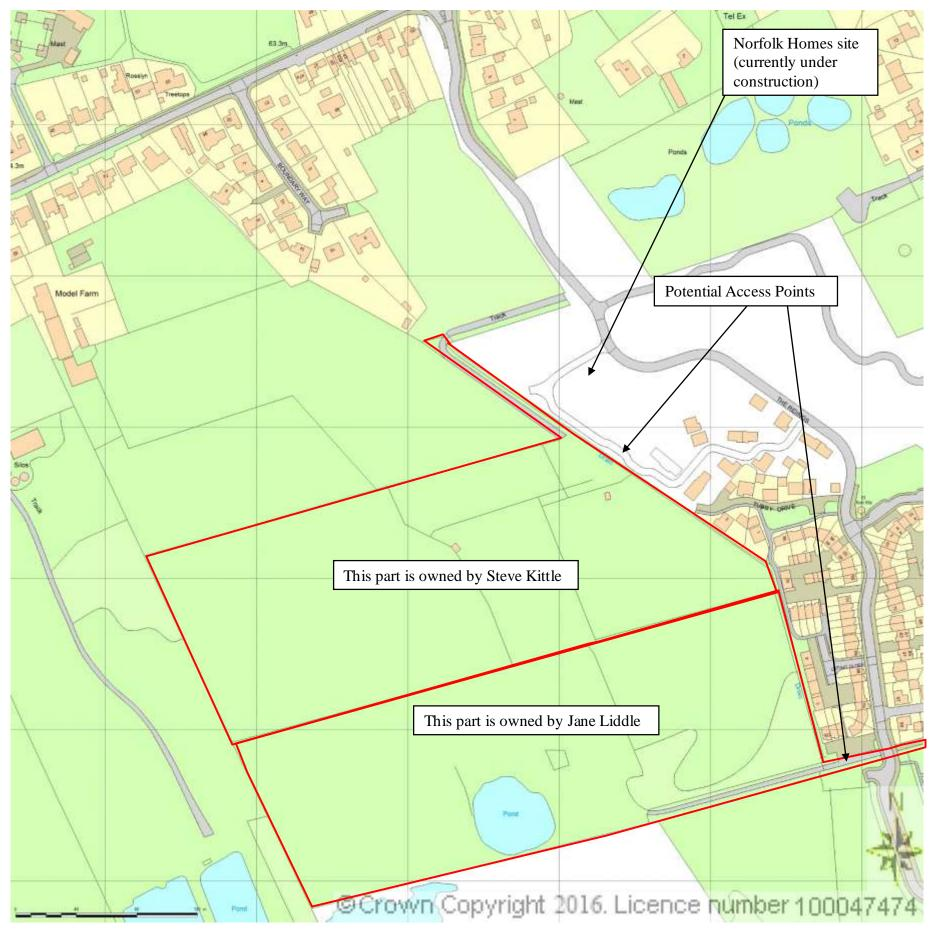
We believe that this report demonstrates that the principle of development on this site is appropriate, achievable and sustainable in line with the NPPF. This site represents a natural extension to the newly built form of this area of Poringland and is therefore the ideal location for any new residential development. There are no constraints upon the site and it is situated within a sustainable location that is serviced by plenty of amenities, therefore we consider this site will allow for the controlled and sustainable growth of housing within the village of Poringland.







SITE LOCATION PLAN AREA 36 HA SCALE 1:2500 on A3 CENTRE COORDINATES: 626139, 302374



Supplied by Streetwise Maps Ltd www.streetwise.net Licence No: 100047474 07/07/2016 11:25:48

Greater Norwich Call for Sites Submission Form

FOR OFFICIAL USEONLY	
Response Number:	GNLP0223
Date Received:	

This form is to be filled out by any interested parties who want to promote a site for a specific use or development to be allocated in the Greater Norwich Local Plan.

Only one form should be submitted for each individual site i.e. it is not necessary for a separate form to be completed for each landowner on a single site in multiple ownerships. However, a separate form must be completed for each individual site submitted.

Your completed form should be returned to the Greater Norwich Local Plan team no later than **5pm** on **Friday 24 June 2016**.

By email: <u>callforsites@gnlp.org.uk</u>

Or, if it is not possible submit the form electronically,

By Post to:

Greater Norwich Local Plan Team PO Box 3466 Norwich NR7 7NX

The responses received as part of the Greater Norwich Local Plan Call for Sites will be published and made available for public viewing. By submitting this form you are consenting to the details about you and your individual site(s) being stored by Norfolk County Council and shared with Broadland District Council, Norwich City Council and South Norfolk District Council, and that the details of the site will be published for consultation purposes.

Further advice and guidance can be obtained by visiting the Greater Norwich Local Plan website or by contacting the Greater Norwich Local Plan team directly:

Website: <u>www.greaternorwichlocalplan.org.uk</u> E-mail: <u>callforsites@gnlp.org.uk</u> Telephone: 01603 306603

1a. Contact Details	
Title	Mr
First Name	james
Last Name	collister
Job Title (where relevant)	
Organisation (where relevant)	
Address	Parker Planning Services
	Ketteringham Hall
	NULL
	Ketteringham
	Norfolk
Post Code	NR189RS
Telephone Number	1603516319
	NULL
Email Address	james@parkerplanningservices.co.uk

1b. I am...

Planning Consultant

1c. Client/Landowner Details (if different from question 1a)		
	1	
Title		
First Name		
Last Name		
Job Title (where relevant)		
Organisation (where		
relevant)		
Address		
Telephone Number		
Email Address		

2. Site Details	
Site location / address and post code	Land North of Heath Loke and the west of the Street
(please include as an attachment	NULL
to this response form a location plan of the site on an scaled OS	NULL
base with the boundaries of the site clearly shown)	Poringland
	Norfolk
Grid reference (if known)	TG262022

Site area (hectares)	9.2
Site parish	Poringland
Site district	South Norfolk

Site Ownership	
3a. I (or my client)	
Is the sole owner of the site	
3b. Please provide the name, address and contact details of the site's landowner(s) and attach copies of all relevant title plans and deeds (if available).	
3c. If the site is in multiple landownerships do all landowners support your proposal for the site?	Yes
3d. If you answered no to the the sites owners support you	e above question please provide details of why not all of ir proposals for the site.

Current and Historic Land Uses

4a. Current Land Use (Please describe the site's current land use e.g. agriculture, employment, unused/vacant etc.)

pasture land		
4b. Has the site been previously developed?	No	
4c. Describe any previous uses of the site. (please provide details of any relevant historic planning applications, including application numbers if known)		
Pasture agricultural land		

Proposed Future Uses

5a. Please provide a short description of the development or land use you proposed (if you are proposing a site to be designated as local green space please go directly to question 6)

Housing

5b. Which of the following use or uses are you proposing?

Market Housing	Yes
Affordable Housing	Yes
Residential Care Home	No
Gypsy and Traveller Pitches	No
Business and offices	No
General industrial	No
Storage and distribution	No
Tourism	No
Recreation & Leisure	No
Community Use	No
Public Open Space	Yes
Other (Please Specify)	NULL
5c. Please provide further details of your proposal, including details on number of	
houses and proposed floorspace of commercial buildings etc.	

between 20-200

5d. Please describe any benefits to the Local Area that the development of the site could provide.

controlled and sustainable growth of housing for the area as housing is required in the area. Also a nice public space could be provided for the local people to use.

Local Green Space

If you are proposed a site to be designated as Local Green Space please complete the following questions. These questions do not need to be completed if you are not proposing a site as Local Green Space. Please consult the guidance notes for an explanation of Local Green Space Designations.

6a. Are you proposing a site to be designated as a Local No Green Space?

6b.Which community would the site serve and how would the designation of the site benefit that community.

NULL

6c. Please describe why you consider the site to be of particular local significance e.g. recreational value, tranquility or richness in wildlife.

NULL

Site Features and Constraints

Are there any features of the site or limitations that may constrain development on this site (please give details)?

7a. Site Access: Is there a current means of access to the site from the public highway, does this access need to be improved before development can take place and are there any public rights of way that cross or adjoin the site?

no public rights of way. It is proposed that the primary access for this site be situated to the north of the site, attaching it to the road network of the new Heath Close development. Of which access points from this estate lead onto Heath Loke and Stoke road. This allows access to the main services in Poringland on The St and is 3 miles drive to the A146 and A47.

7b. Topography: Are there any slopes or significant changes of in levels that could affect the development of the site?

No constraints.

7c. Ground Conditions: Are ground conditions on the site stable? Are there potential ground contamination issues?

stable site.

7d. Flood Risk: Is the site liable to river, ground water or surface water flooding and if so what is the nature, source and frequency of the flooding? No flood risk

7e. Legal Issues: Is there land in third party ownership, or access rights, which must be acquired to develop the site, do any restrictive covenants exist, are there any existing tenancies?

no legal issues

7f. Environmental Issues: Is the site located next to a watercourse or mature woodland, are there any significant trees or hedgerows crossing or bordering the site are there any known features of ecological or geological importance on or adjacent to the site?

watercourse down the east side. A few type B trees situated throughout the site which would be protected.

7g. Heritage Issues: Are there any listed buildings, Conservation Areas, Historic Parklands or Schedules Monuments on the site or nearby? If so, how might the site's development affect them?

No listed buildings.

7h. Neighbouring Uses: What are the neighbouring uses and will either the proposed use or neighbouring uses have any implications?

to the east is a new housing development. The rest of the land is agriculture.

7i. Existing uses and Buildings: are there any existing buildings or uses that need to be relocated before the site can be developed.

no

7j. Other: (please specify): no constraints.

Utilities		
8a. Which of the following are likely to be readily available to service the site and enable its development? Please provide details where possible.		
Mains water supply	Yes	
Mains sewerage	Yes	
Electricity supply	Yes	
Gas supply	Unsure	
Public highway	Yes	
Broadband internet	Yes	
Other (please specify):	NULL	
8b. Please provide any further information of	n the utilities available on the site:	
thats all		

Availability
9a. Please indicate when the site could be made available for the land use or
development proposed.
Immediately
9b. Please give reasons for the answer given above.

The owners are looking to develop the site as can be seen with a development proposal put forward.

Market Interest

10. Please indicate what level of market interest there is/has been in the site. Please include relevant dates in the comments section.

Site is being marketed		
Comments	Already in discussion with Norfolk Homes.	
Comments	Alleddy in disedssion with Nonoix Homes.	

Delivery		
11a. Please indicate when you anticipate the proposed development could be begun.		
Immediately		
11b. Once started, how many years do you think it would take to complete the proposed development (if known)?		
unsure		

Viability		
12a. You acknowledge that there are likely to be policy requirements and Community Infrastructure Levy (CIL) costs to be met which will be in addition to the other development costs of the site (depending on the type and scale of land use proposed). These requirements are likely to include but are not limited to: Affordable Housing; Sports Pitches & Children's Play Space and Community Infrastructure Levy	Yes	
12b. Do you know if there are there any abnormal costs that could affect the viability of the site e.g. infrastructure, demolition or ground conditions?	No	
12c. If there are abnormal costs associated with the site please provide details:		
NULL		
12d. Do you consider that the site is currently viable for its proposed use taking into account any and all current planning policy and CIL considerations and other abnormal	Yes	

 development costs associated with the site?

 12e. Please attach any viability assessment or development appraisal you have undertaken for the site, or any other evidence you consider helps demonstrate the viability of the site.

 Please see Call for Sites document

Other Relevant Information

13. Please use the space below to for additional information or further explanations on any of the topics covered in this form

Please see call for sites document

Check List

Your Details		
Site Details (including site location plan)		
Site Ownership		
Current and Historic Land Uses		
Proposed Future Uses		
Local Green Space (Only to be completed for proposed Local Green		
Space Designations)		
Site Features and Constraints		
Utilities		
Availability		
Market Interest		
Delivery		
Viability		
Other Relevant Information		
Declaration		

14. Declaration

I understand that:

Data Protection and Freedom of Information

The Data Controller of this information under the Data Protection Act 1998 will be Norfolk County Council, which will hold the data on behalf of Broadland District Council, Norwich City Council and South Norfolk District Council. The purposes of collecting this data are:

- to assist in the preparation of the Greater Norwich Local Plan
- to contact you, if necessary, regarding the answers given in your form
- to evaluate the development potential of the submitted site for the uses proposed within the form

Disclaimer

The responses received as part of the Greater Norwich Local Plan "Call for Sites" will be published and made available for public viewing. By submitting this form you are consenting to the details about you and your individual sites being stored by Norfolk County Council, and the details being published for consultation purposes. Any information you consider to be confidential is clearly marked in the submitted response form and you have confirmed with the Council(s) in advance that such information can be kept confidential as instructed in the Greater Norwich Local Plan Call for Sites Response Form Guidance Notes.

I agree that the details within this form can be held by Norfolk County Council and that those details can be shared with Broadland District Council, Norwich City Council and South Norfolk District Council for the purposes specified in this declaration.

Name	Date
James Collister	7/7/2016